miles there-and-back. left of the gate at the impoundment dike. Water Trail is three Pine Tree Trail at the end of Water Trail by going up the hill Water Trail does not make a loop but you may connect to

Meadows and Jugtown Mountain to the west. an excellent view of the Reservoir to the east and Landsdown version of nearby Round Top Mountain and at the top there is Little Round Top Trail ascends a 200-foot hill that is a little

aware of changing trail conditions. create new ones. Fires are not permitted along the trails. Be are reminded to stay on the trails, not alter trail markings or of the park by closing. For safety and habitat protection, visitors Day visitors should plan their trail activities so they will be out

### Round Valley Recreation Area's day use facilities are Access for Persons with Disabilities



English or 1-866-658-774 for Spanish. N Relay & CapTel Service at 711 or 1-800-852-7897 for disability access needs. Text telephone (TTY) users, call the contact the park office for further information regarding special aid room at the beach has beach wheelchairs available. Please partially accessible to persons with disabilities. The first

### INTRODUCTION -

AHOTZIH fishing and camping to ice boating and cross-country skiing, Round Valley Recreation Area offers a variety of year-round activities. Located in Hunterdon County's Highlands, Round Valley Recreation Area is an oasis for recreation and relaxation. From swimming,

(O) @ИЕМЈЕВЗЕҮSТАТЕРАВКS

ряо.гтгэяолдиагуяачии

and turn right onto Route 618. From Trenton: Take Route 31 North

Zff5-25880.L.N ,nonsd9J

beoЯ nonedal-notnet2 0221

2 miles on the left.

908-536-6355

is approximately 3 miles on the right.

At the stop sign, turn left onto County

Road. Park entrance is approximately

cross Route 22 taking Round Valley Access

Directions: From East: Route 78 West to

ΑЭЯΑ ΝΟΙΤΑЭЯЭЭЯ ΥЭЛЛАУ ДИООЯ

At the next traffic light use the jug handle to

Exit 20A. At the traffic light turn right for 22 West.

係 FACEBOOK.COM/NEWJERSEYSTATEPARKS

Route 629 (Lebanon-Stanton Rd.) Park entrance

by the raising and lowering of the water in the reservoir. form the swimming area, separating it from the main part of the reservoir. The level of water in the swimming area is not affected public in the spring of 1977. An earth dam was constructed across a narrow cove of water along the west side of the reservoir to resulted in the construction of Round Valley Reservoir and eventual completion of the recreation area, which was opened to the Law and its companion Water Bond Act. Through this legislation, water was to be conserved and effectively managed. This To meet the increasing demand for water and recreational facilities, the New Jersey Legislature enacted the 1958 Water Supply

reforestation program at Round Valley. The program continued over the next few years. In 1966, parks and forestry personnel, along with 225 boy scouts, planted 6,000 pine trees on five acres of land as part of a

### FEATURES & ACTIVITIES

500 feet above the shoreline and 834 feet above sea level. of igneous rock at the east end of Round Valley, rises almost throughout the year. Cushetunk Mountain, lying on a bed of the reservoir offer a variety of recreational activities picnic facilities and wilderness campsites. The clear waters The 1,288-acre recreation area includes a swimming area, 180 feet deep. It has a water capacity of 55 billion gallons. Round Valley Reservoir covers 2,350 acres and is more than

# **g**nimmiw<sup>2</sup>

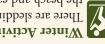
supplies may be purchased. Inner tubes, rafts and other station and a concession building where food and beach includes changing rooms, restrooms, showers, a first-aid duty during the summer season. The beach area Swimming is permitted, while lifeguards are on

Hotation devices are not permitted in the swimming area.

the beach area. Pets is not permitted in beach. Grilling volleyball nets on the two playgrounds and allowed. There are device (PFD) is Only a U.S. Coast Guard approved personal flotation

26 feet must wear a PFD in winter (Nov. 1 – May 1).

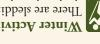
boating and fishing are permitted.



can use snow-covered trails. Ice skating is not permitted. Ice the beach and east picnic area. Cross-country skiers

sailboard must wear their PFD. All boaters on vessels under

vessels under 14 feet or in a canoe, kayak, inflatable boat or



There are sledding hills located near the park office, at



## -₩-

the park. Each area offers picnic tables, grills, restroom west picnic area is on a hill overlooking the reservoir and on tree-shaded grassy spots at each end of the beach; the area. The north and east picnic areas are located

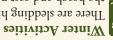




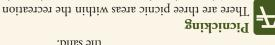
Boating

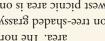
A boat launch, administered by New Jersey DEP

is required for each person on board a watercraft. Boaters in Doaters should read the signs posted at the boat launch. A PFD nearest shoreline. To ensure a safe and enjoyable experience, time all boaters must clear the reservoir and proceed to the speed on the reservoir reaches 25 miles per hour at which of the campground. The lights flash when the sustained wind the north dam, south dam, public boat launch and at the center site. Round Valley has white, flashing wind warning lights on Round Valley's day use area is only for campers boating to their motorboats (up to 10 horsepower) are permitted. The launch in 908-735-8793, for further information. Sailboats, canoes and contact the park office, or New Jersey DEP Fish & Wildlife at hunting or trapping license or boat launch permit. Please Launching is permitted with the ownership of a current fishing, Fish & Wildlife, is located north of the day use area.





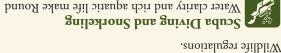




facilities and playgrounds.




apply. Fishing is subject to New Jersey DEP Fish & regulations; anglers must follow the posted signs that trout lake. Round Valley Reservoir has special fishing DEP Fish & Wildlife manages the reservoir as a trophy trout. Rainbow trout are stocked annually. New Jersey and smallmouth bass, as well as an abundance of lake Round Valley Reservoir, including largemouth



comply with diving rules and hours. to check-in prior to a dive, check-out after each dive and Oct. 31. Scuba divers must be certified. Divers are required a dive flag. Diving is permitted from April 1 through at the park office, have a dive buddy, inflatable vest and in New Jersey for scuba. All divers are required to register Valley Reservoir one of the best freshwater lakes

### Volunteering

please contact the park office. Recreation Area are welcome. For further information, Volunteers to maintain and improve Round Valley

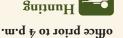


purification systems. Primitive restrooms are available plan for a wilderness experience and bring back up water and south ends of Campground Trail. Campers should available at hand-pumped spigots located at the north All sites are pet friendly. Potable drinking water is is a secluded clearing in the woods with a fire ring. mountain biking on a steep and rugged trail. Each site lot and can only be reached by boat or by hiking or Campsites are three to six miles from the south parking campsites are open from April 1 through Oct. 31. Round Valley's 77 family and 8 group wilderness

Department of Environmental Protection

State Park Service

State of New Jersey



shotgun hunting are permitted on a seasonal Waterfowl hunting, deer bow hunting and deer

the park office. All campers must check-in at the park

camping.nj.gov. Same day reservations can be made at

along the trail. Advanced reservations can be made at

New Jersey DEP Fish & Wildlife regulations. park office for more information. Hunting is subject to hunting is permitted by boat only. Please contact the are required to register at the park office. Waterfowl basis within specific areas of the park. All deer hunters

# Buider

There are more than 20 species of fish inhabiting



lisiT

Trail (red) that provides access to Campground Round Valley has six official trails: Cushetunk

Trail (yellow); Pine Tree Trail (green); Hike and Bike

lot. Itails are open year-round. Top Trail (sky blue). All trails begin from the south parking Trail (white); Water Trail (dark blue) and Little Round

Trail three miles from the south parking lot. Campground Campground Trail (yellow), which begins from Cushetunk has no outlet or connection. An old woods road serves as riders. Users must follow the same trail back since it for experienced hikers, mountain bikers and horseback rocky and steep in places which makes it more suitable open and heavily wooded areas. The trail surface is rugged, traverses Cushetunk Mountain and passes through both Campground Trail are multi-use trails. Cushetunk Trail The 7.6-mile-long Cushetunk Trail and the 3-mile-long

sides of the reservoir. Trail provides access to the campsites along the south and east

woodlands and are ideal for young children, birdwatchers each approximately one mile long. They pass through pine Pine Tree Trail and Hike and Bike Trail are loop trails.

and seniors.



approach or attract bears by making food available. Black bears are found throughout New Jersey. Do not

Fish & Wildlife at njfishandwildlife.com/bears for additional nuisance behavior to the park office. Visit New Jersey DEP (1-877-927-6337) immediately. Please report any damage or bear! To report an aggressive bear, call 1-877-WARNDEP Feeding bears is dangerous and illegal. Never run from a

information on bear safety.

times. Please clean up after your pets. in length and under the control of the owner at all Pets must always be on a leash no longer than six feet **S19/I** 

Trash cans are not provided. Don't forget to recycle! Bring a bag or two and carry your trash out with you. Keep It Clean and Green

### **NOT PERMITTED**

are NOT permitted in this park ATVs, alcoholic beverages, drones, smoking and vaping $^{\star}$ 

Call 1-877-WARN-DEP (1-877-927-6337) or 911.

To report an emergency or suspicious activity.

ələidəv lanovər yu və vələtin vino bəttimrəq şniqav han şnisom?\*

## Recreation Area Round Valley



